Appendix 11: Object Name Book for Ordnance Survey sheet Somerset 72 NE

Source: The National Archives (extracts only); Reference number: OS 35/6392

Medicine or an one court when collection and entered by Hiterminger of the in Committee 1901						
lowerset the happened as allered finitialled in red by to fragues @ Dutte informany, 90 2						
List of Names	Various modes of	Authority for those modes of	Situation		ion	Descriptive Remarks, or other General Observations
as written on the Plan	Spelling the same Names	Spelling	Sheet	Plan	Trace	which may be considered of Interest
Haish Drore		or M. Bany and describ Passesses ing port of 220 attacked a 63. 1/200 of exx. 8	40	87	123	An been ation road extending from this bridge to Grog same
Titness Drove X	Letress Prove As	about See form Base attle	1/2		1.4	An occupation road extending from Huish Oron in a south direction to field
rtontease Drove	Bartonleage Droce As	above. See form & 250 actd	42		46	An eccupation road extending from the south end of Frog Same in a south ear direction to fields
moor Drove + H	ymost Prove its See	above See form ld. 230 atte	4 72	8	45	An occupation road extending from a main road afew chams south of Briance Bridge in a west and south direction to fields.
ish Level Hu	ish Level As . See	above See form \$3.20 allk	42		123	A large area of flat parties land dituate in mediately south of Lang. Hell he hangeport tothers.

has collected and entered by Humminger J. b. A mi Pleasulet . 1901. WBAL (1771a)-22150-23000 5 Names & as altered initealled in graduly to hayous CEMPS List of Names Situation Descriptive Remarks, or other Authority for those modes of General Observations as written on the Plan Spelling the same Names Spelling which may be considered of Interest Mer Wm Bany and assist out 12 8 245 A long narrow strip of rough pasture The Hill. Langport. land formerly used as a tourna po land formerly used as a toping path Lee form Od. 200 attached being probable loits the River Parrett See 15 1/2000 of LXXII 5 South of Hush Bridge the property of the Drainage Commissioners. Bridge Huish Bridge Hursh Bridge As above See form to 25 attle 42 5 2 An iron Bridge aparming the River Ban See Bd. 1/2500 of 1000 8 5 A bridge situate on the main road about 16 chains south of Breanell's Bridge Bishop's Clyse Bishop's blyke to above See formed 200 attacked ye 5 5 A sluce situate on the east brank of the River Parsett. Are west of Shorten Bicknell's Bridge Bicknells Bridge As above See form 85.200 atte 42 8 5 A stone lindge sparming the River year.

See 81 /2500 of rank 5 about 20 chains south of St. Mary's Church. the property of the Some Bridge. Duners. as above.

County Council.

4551

Descriptive Remarks, or other Situation Various modes of Authority for those modes of General Observations which may be considered of Interest as written on the Plan Spelling the same Names Spelling ingport Westover V. Heave . added Overson applie to a Sistrict the west portion of fargood & principal own for Start Somey & that portion of Langfort on the west side of the Row Curray Rivel (hot Shaded) see. Form 281, attached Wickhill Boad & Wickhill Road as above. 22 7 "A public road extending from the South and of Batterham's till to wick see Form 231. attacked applie to the facturery Station situate at the west end of Sangfort used for receiving passenger and goods. The property of the G. WK Company. Sangport West P.G. Eremittyck, Q. S. Grouch + Lange Station Station master had East & West Stations, Langport See O.S. 230. No. 2. M: W. & Demond assist over C. Pearce Prome Everyor Euray Rivel Batterham's Drove Batterham's Drove 1x2 an occupation road extending from Batterham Hell to Wick se O.S. 2500 72.7 Frog Lane + Frog Lane as above See Form 231. attacked 72 7 3+6 An occupation road extending from the Sec O. S. 2500 72.7

Lours 2. H. Bear There ... her Names extracted sentered by to Arynez Course in Describer, 1901 Situation E. B. Cely Trevilian (Sept 1) 1. (Seguen) (Widelney Taylor Le for 23 & allastud. 19 7 6 de small nerraes strif of wood silve of Back Frangle Houlden Park Fire Acre Lack time are an above lowery to 7 6 a mall good situate on Plantation Blantation Seefen Bis allocked the can't side of this time how how how how Bight Acre Plantation Eight acre (Rover) as above (scorer) 19 7 5.6 a large wood setuals Dangport End & Langfort End as above (noner) 727 5 a small worth situate Plantation R. P. Blantation Sufin 130. allasted at the final of the traylor at the function of the toragton to with the main road from Sandon to Langport for as

Park Tranc & Jack Lone On above (oroner) 79 7 56 an accupation Lee for 230, attached

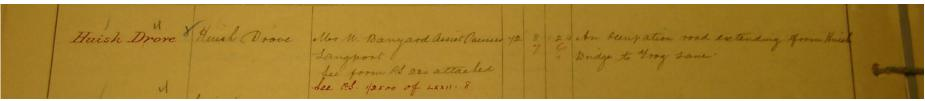
mer se as aftered quitalled in red 8 % att

as written on the Plan

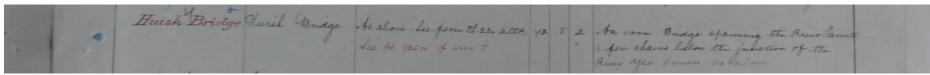
Park Strip & Jark Strip Plantation Stontation

Authority for those modes of


Spelling



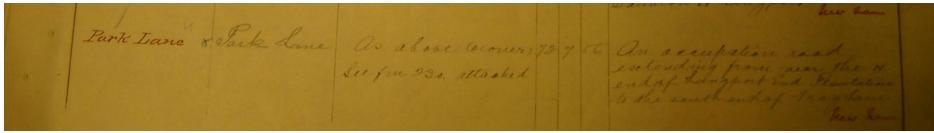
"An occupation road extending from Huish Bridge to Frog Lane".



"An iron bridge spanning the River Parrett a few chains below the junction of the River Yeo".



"An occupation road extending from the junction of roads 17 chains east of Merricks Farm to the main road north west of Langport".



"An occupation road extending from near the N. end of Langport End Plantation to the south end of Frog Lane".